

Streamlining Task Force


The ALADIN Program

Improving Land Development Management in Orange county

August 18, 2011




- Background
- Land Development Management
 System Project (LDMS)
- Future Project Plans





- Background
- Land Development Management
 System Project (LDMS)
- Future Project Plans





February 2005 - 'Aladin' Proposal for Land Development Modernization

- Goals Included:
 - Improve Land Development Decisions
 - Increase Accountability
 - Provide Easier Access to Project Information
 - Improve Customer Service




Aladin Projects



Central Addressing System



Concurrency System



Central GIS Data Repository



Land Development Management System (LDMS)



Document Management System




Aladin Projects



Central Addressing System



Concurrency System



Central GIS Data Repository



Land Development Management System (LDMS)



Document Management System



Aladin Timeline

- **2006** Study Determined Scope and Requirements for LDMS
- **2007 Central GIS Data Repository Completed**
- 2008 Central Addressing System Completed LDMS Phase 1 Project Begins
- **2009 Concurrency System Completed**
- **2010 Document Management System Completed**
- 2012 Planned Completion of LDMS Phase 1





ALADIN (Addressing, Land and Development Information Network) is Orange County's comprehensive information system for managing all aspects of land development, including permitting, development review, inspections and development support.

NEWS

FPD Permittin

We plan to go live with EPD (Environmental Protection Division) permitting on August 19, 2011. Work will then ramp up on building permitting, contractor licensing, and inspections; the final piece of ALADIN.

RAC (Roadway Agreement Committee)

We went live with RAC (Roadway Agreement Committee) on June 10, 2011. This completes all the different committees that make up the land development process, before we start with the permitting process.

Read more >>

RESOURCES

- Concurrency
- Impact Fees
- Impact Fee Calculator
- County Fees
- Codes & Ordinances
- Land Development Process
 Flowcharts
- Permitting Guides
- Meetings & Calendar


 \forall

407-836-5600 - Aladin@ocfl.net

Aladin ® Orange County Government, Florida



- Background
- Land Development Management
 System Project (LDMS)
- Future Project Plans





Business Scope

- Planning and Zoning Committee
- Development Review Committee
- Board of Zoning Adjustments
- Planned Development Management
- Construction Plan Review
- Platting Management
- Road Agreement Committee
- Lot Split Management
- Contractor Licensing
- Environmental & Flood Plains Permitting
- Building, Underground, Land Use, and Use Permitting
- Inspections
- Public Portal
- Research



LDMS Project

Business Scope

- Planning and Zoning Committee
- Development Review Committee
- Board of Zoning Adjustments
- Planned Development Management
- Construction Plan Review
- Platting Management
- Road Agreement Committee
- Lot Split Management
- Contractor Licensing
- Environmental & Flood Plains Permitting
- Building, Underground, Land Use, and Use Permitting
- Inspections
- Public Portal
- Research


Completed



LDMS Project


Project Improvements

- Consolidated Project Review
- Status Tracking
- Report Automation
- Automated Notifications
- Consistent Fee Management
- Improved Scheduling
- Automated Agendas





- Background
- Land Development Management
 System Project (LDMS)
- Future Project Plans





Future Project Plans

LDMS Enhancements

- Expansion of Online Permitting
- Improved Public Notifications Processes
- Mobile Technology for Inspections

Electronic Plan Submissions

- Online Portal Enhancements
- Hardware and Software Upgrades



Streamlining Task Force

The ALADIN Program

Improving Land Development Management in Orange County

August 18, 2011